

Crossrail 2: Eastern Phase

Unlocking growth for jobs and homes across East London and Essex









Overview

Crossrail 2 is a proposed rail line linking South West and North Fast London through a central, sub-surface core.

An Fastern Phase has been identified in previous TfL scheme proposals. This brochure sets out the need for and benefits of such an investment.

The Eastern Phase supports the planned growth of East London, Thurrock and South Essex.

Of the growth forecast for London in the next 25 years, 38% of the homes to be built and 41% of the jobs created are planned for Fast London, A further 31.000 homes and 37,000 jobs are planned in Thurrock and South Essex.


Crossrail 2 services would connect to Barking, via Hackney and Stratford. At Barking, Crossrail 2 would link with the existing Essex Thameside lines serving Thurrock and South Essex.

The Fastern Phase would halve travel times. saving up to 30 minutes on journeys between Essex, Thurrock, East and Central London.


An interchange at Stratford International would allow for fast connections with Kent High Speed services, the Overground, the Underground, Docklands Light Railway and the new Flizabeth Line.

East London. Thurrock and South Essex make up one of the UK's largest strategic locations for growth and development. The Eastern Phase would provide the transport infrastructure required to realise and sustain this ambition.

















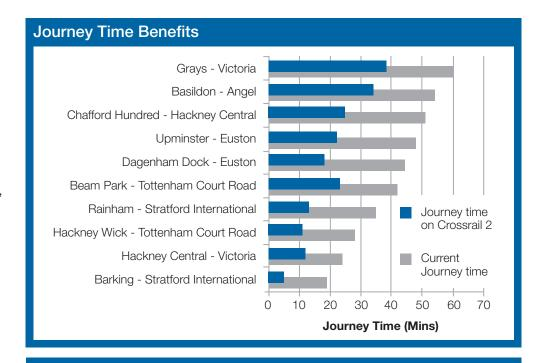


The Eastern Phase will provide the infrastructure to support the development proposed for East London, Thurrock and South Essex.

Hackney Newham **Barking & Dagenham** Havering **Thurrock** South Essex By 2041 Bv 2041 By 2041 By 2041 By 2021 Bv 2035 Population growth: 89.800 Population growth: 184,000 Population growth: 106.600 Population growth: 63.500 Population growth: 40.700* Population growth: 27.500* Job creation: 34,000 Job creation: 161,000 Job creation: 17,000 Job creation: 16.000 Job creation: 26.000** Job creation: 11.100 New homes built: 40.800* New homes built: 83,600* New homes built: 48.500* New homes built: 28,900* New homes built: 18.500 New homes built: 12,500 Driven by significant Driven by the area around Driven by significant Driven by new station and Driven by significant Driven by significant housing development of jobs and the Olympic Park. developments at Barking developments at Beam development at Lakeside. developments around homes at Hackney Wick Riverside, Castle Green and the new Purfleet West Horndon, Laindon attracting over 4 million Park. Havering Riverside. Ford Stamping Plant and Media Village, London and a new fashion hub and Basildon. visitors per year. A new and the London Gateway and Tilbury Port. at Hackney Central station and significant Sustainable Industries 250,000 visitors per year attracting 2.6 million regeneration around Park. to Rainham Marshes. visitors per year. Fast Ham town centre. * figure calculated based on 2.2 people per household ** iob creation to 2026 Basildon West Horndon To North-East London Laindon & Lea Valley Upminster Hackney Stratford Central International Barking Barking an Dalston Hackney Legend East Ham Angel **Euston St. Pancras** Beam Park Planned Route Ockendon Eastern Phase on Existing Track Dagenham Dock Rainham Eastern Phase on New Track **Tottenham Court Road** Thurrock **Borough Boundaries** Station Victoria **Chafford Hundred** Purfleet Grays To South

Headline Benefits

- Connects East London, Thurrock and South Essex growth areas with Central London's economy.
- Reduces journey times, many by more than 50%.
- £20.5 billion boost to the economy, over the life of the scheme, due to journey time savings alone.*
- Interchanges with HS1 Kent services at Stratford International.
- Much needed transport improvements for Essex Thameside growth area, with forecast population growth of 512,000 and 265,000 new jobs by 2041.
- Provides additional capacity for 67,500 commuters in the morning peak.
- Trains every 4 minutes between Barking and Hackney, and 8 minutes from Basildon and Grays.
- Caters for increased capacity from South Essex without the need to rebuild Fenchurch Street.
- Relieves overcrowding on Essex Thameside Route, the District Line. Hammersmith & City Line and London Overground.
- Provides a long overdue direct connection between East London and Central London.
- Provides direct Central London links to Eurostar at St Pancras International. HS2 at Euston, and Elizabeth Line (Crossrail 1) at Tottenham Court Road.



Eastern Phase Contact Details:

Paul Bowker

Group Manager, Networks and Transportation

20208 356 8123

Paul.Bowker@Hackney.gov.uk

Ben Knowles

Deputy Head of Communications and Consultation

2008 356 2869

Ben.Knowles@Hackney.gov.uk

Rackney Service Centre, 1 Hillman Street, London E8 1DY



Printed and published by GHD on behalf of London Borough of Hackney.

^{*} based on high level analysis.